Rio Grande Boulevard

Complete Street Concept Plan

Luke Schwartz
Kimley-Horn and Associates, Inc.








Agenda


- Introduction and Overview of Plan Purpose
- Existing Issues and Areas of Focus
- Examples of Potential Improvement Elements
- Next Steps
- Questions
- Open House



Planning Context





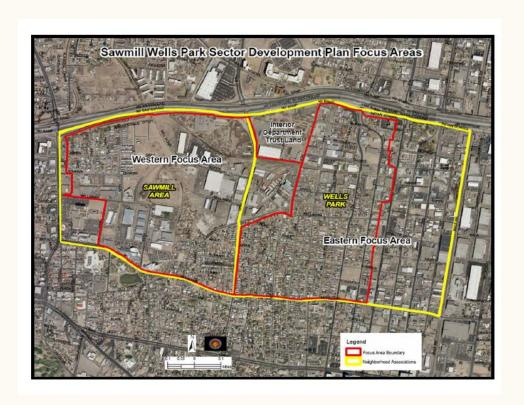



2010

1986 2013



Planning Context

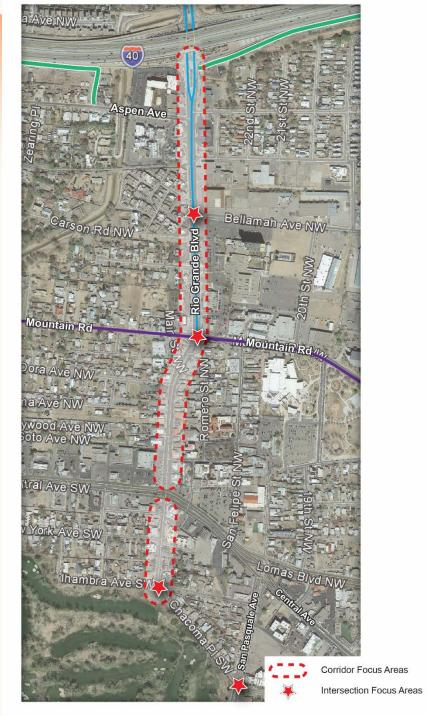






Overview

- Implementable transportation improvements
- Build off previous plans and explore new solutions
- Two Focus Areas
 - Rio Grande Blvd Central Ave to I-40
 - Rio Grande Blvd South of Central Ave
- Focus on:
 - Safety & Traffic Calming
 - Walkability
 - Bicycle Circulation & Connectivity
 - Placemaking









What are Complete Streets?

A complete street is **designed to enable** safe travel for all users.

"Complete" means different things in different places...

...a complete street in one community or neighborhood may not be in another























An incomplete street...



...some private investment, maybe with a little public help...



...some public investment in streetscape...



...finally, some neighborhood ownership and pride.



Why Complete Streets

- All Users / All Modes of Travel
 - Approach to designing streets inclusive of the needs of everyone
- Active Living
 - Promote active living and community health by encouraging walking and cycling
- Supports Development
 - Creates street interest and improved access to commercial areas
- Cost effective
 - Street right-of-way as civic realm maximizes public funds
- Placemaking
 - Streets can create vibrant public spaces that encourage community activity and happiness

Existing Corridor



Existing Corridor





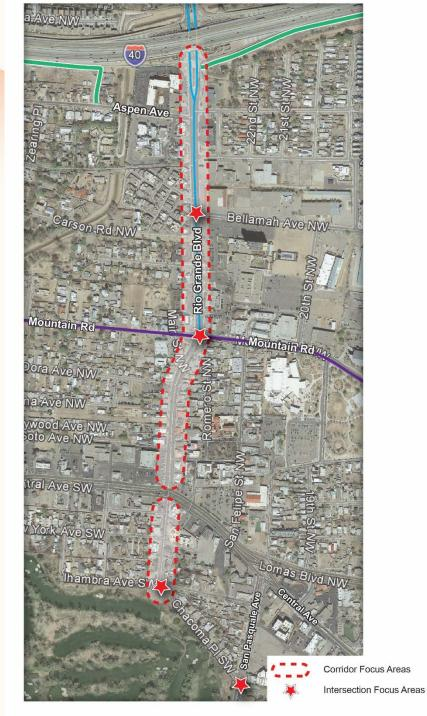
Existing Corridor





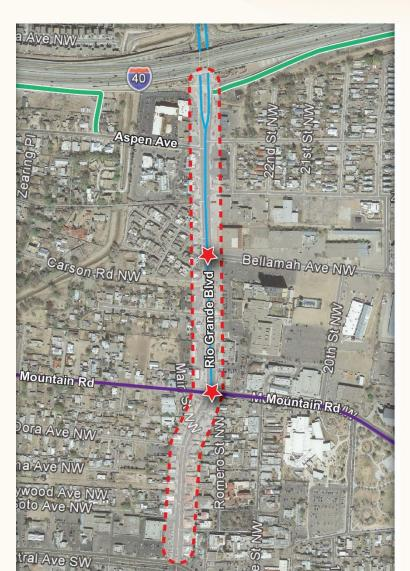
Areas of Focus

- North End: Rio Grande Boulevard from Central Ave to I-40
- South End: Rio Grande Boulevard South of Central Avenue





Central Avenue to I-40 Focus



- Walkability
- Pedestrian safety, comfort and crossing barriers
- Bicycle Facilities and Connectivity to Bicycle System
- Rio Grande Blvd/Mountain
 Rd Intersection

Central Avenue to I-40 Focus





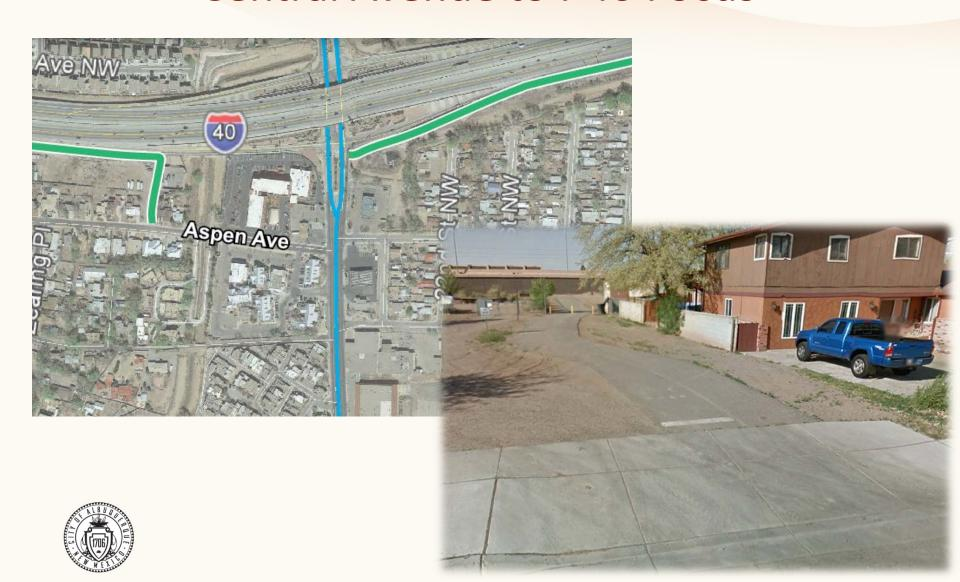
Central Avenue to I-40 Focus





mley»Horn

Central Avenue to I-40 Focus





South of Central Ave Focus

- Opportunities for Streetscape and Pedestrian Enhancements
- Rio Grande/Alhambra Intersection
- San Pasquale/Chacoma Intersection

South of Central Ave Focus



South of Central Ave Focus











































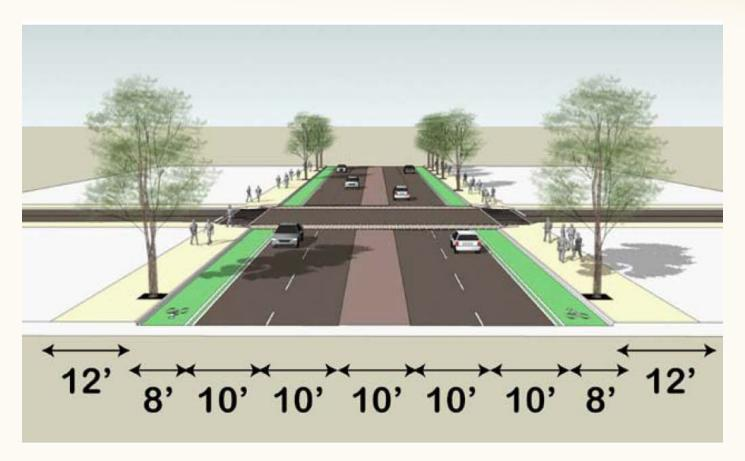










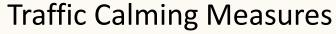






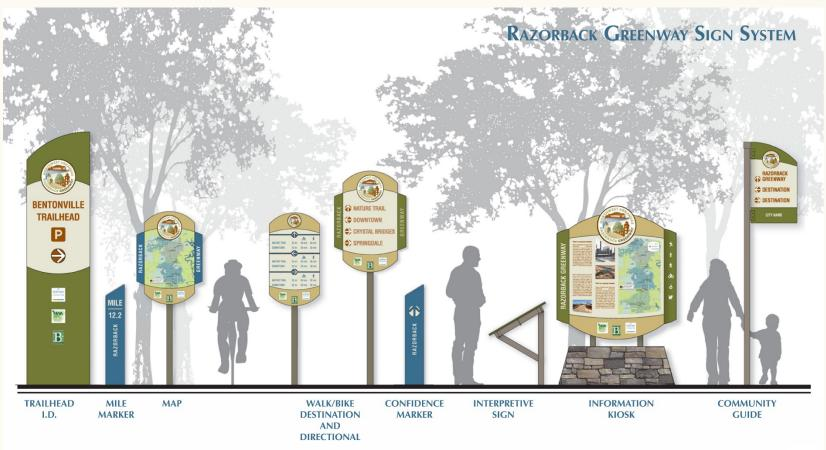
















Next Steps

- Identify issues and priorities from community & stakeholder outreach
- 2. Study existing corridor geometrics, traffic conditions and multimodal activity
- 3. Develop initial improvement recommendations
- 4. Refine improvement recommendations with input from City and stakeholders
- 5. Final Plan





Questions for You:

How do you use the corridor?
What are the priorities for the corridor?
What are the current issues/challenges
with the corridor?
What types of improvements would you
like to see?



Open House

RIO GRANDE BOULEVARD

Complete Street Concept Plan



What are the greatest needs for this corridor?

CORRIDOR NEEDS	PRIORITY LEVEL		
	1st PRIORITY	2nd PRIORITY	3rd PRIORITY
Reduce Traffic Delays & Congestion for Drivers			
Improve Bicycle Facilities along Rio Grande Boulevard			
Improve Connectivity to Other Bicycle Facilities			
Improve Sidewalks and Pedestrian Environment			
Provide Additional Pedestrian Crossing Locations along Rio Grande Blvd.			
Reduce Speeding and Calm Traffic			
Provide Better Directional Signage & Wayfinding			

Place a maximum of <u>three</u> dots in the applicable boxes above, corresponding to the items you consider to be the top three priorities for improvements to the corridor.





